

4, Panposh, Rourkela, Odisha 769004, India

Rourkela

Odisha

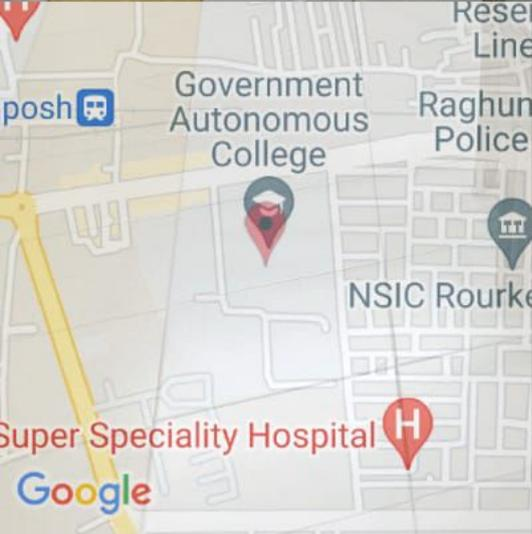
India

2021-11-25(Thu) 12:16(pm)



28°C

82°F



4, Panposh, Rourkela, Odisha 769004, India

Rourkela

Odisha

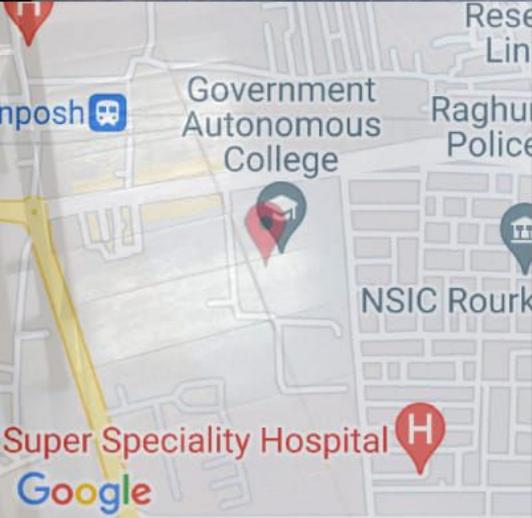
India



28°C

82°F

2021-11-25(Thu) 12:16(pm)



6RG5+GGV, Raghunathpali, Rourkela, Odisha 769004, India

Rourkela

Odisha

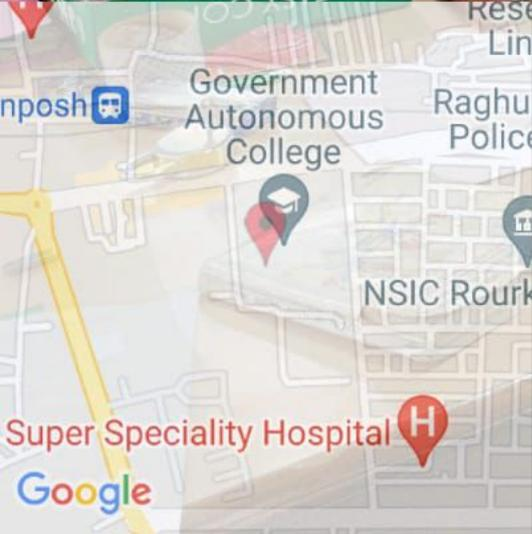
India

2021-11-25(Thu) 12:09(pm)



27°C

81°F



J 4/2, Civil Township, Rourkela, Odisha 769004, India

Rourkela

Odisha

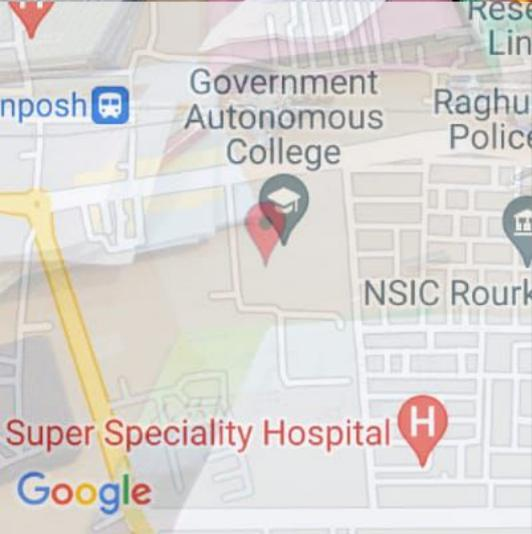
India

2021-11-25(Thu) 12:10(pm)



27°C

81°F



J 4/2, Civil Township, Rourkela, Odisha 769004, India

Rourkela
Odisha
India




27°C
81°F

2021-11-25(Thu) 12:10(pm)



GPS Map Camera



Rourkela, Odisha, India

4, Panposh, Rourkela, Odisha 769004, India

Lat 22.226326°

Long 84.808968°

22/03/22 11:11 AM



$X^T(A) = \begin{pmatrix} 1 & 2 & 0 \\ 0 & 1 & 1 \\ 0 & 0 & 1 \end{pmatrix}$

$X^T(B) = \begin{pmatrix} 1 & 2 & 0 \\ 0 & 1 & 1 \\ 0 & 0 & 1 \end{pmatrix}$

$X^T(C) = \begin{pmatrix} 1 & 2 & 0 \\ 0 & 1 & 1 \\ 0 & 0 & 1 \end{pmatrix}$

$X^T(D) = \begin{pmatrix} 1 & 2 & 0 \\ 0 & 1 & 1 \\ 0 & 0 & 1 \end{pmatrix}$

$X^T(E) = \begin{pmatrix} 1 & 2 & 0 \\ 0 & 1 & 1 \\ 0 & 0 & 1 \end{pmatrix}$

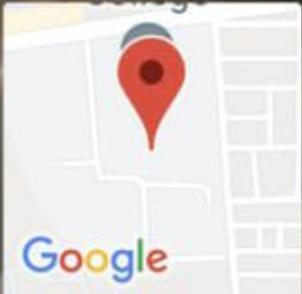
$X^T(F) = \begin{pmatrix} 1 & 2 & 0 \\ 0 & 1 & 1 \\ 0 & 0 & 1 \end{pmatrix}$

$X^T(G) = \begin{pmatrix} 1 & 2 & 0 \\ 0 & 1 & 1 \\ 0 & 0 & 1 \end{pmatrix}$

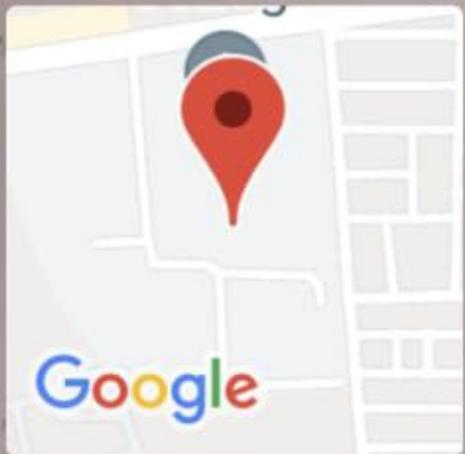
$X^T(H) = \begin{pmatrix} 1 & 2 & 0 \\ 0 & 1 & 1 \\ 0 & 0 & 1 \end{pmatrix}$

Smart Vision

GPS Map Camera



Rourkela, Odisha, India
4, Panposh, Rourkela, Odisha 769004, India
Lat 22.22569°
Long 84.80888°
22/03/22 11:48 AM




Rourkela, Odisha, India
4, Panposh, Rourkela, Odisha 769004, India
Lat 22.225648°
Long 84.808891°
22/03/22 11:46 AM




GPS Map Camera

Smart
Vision



GPS Map Camera



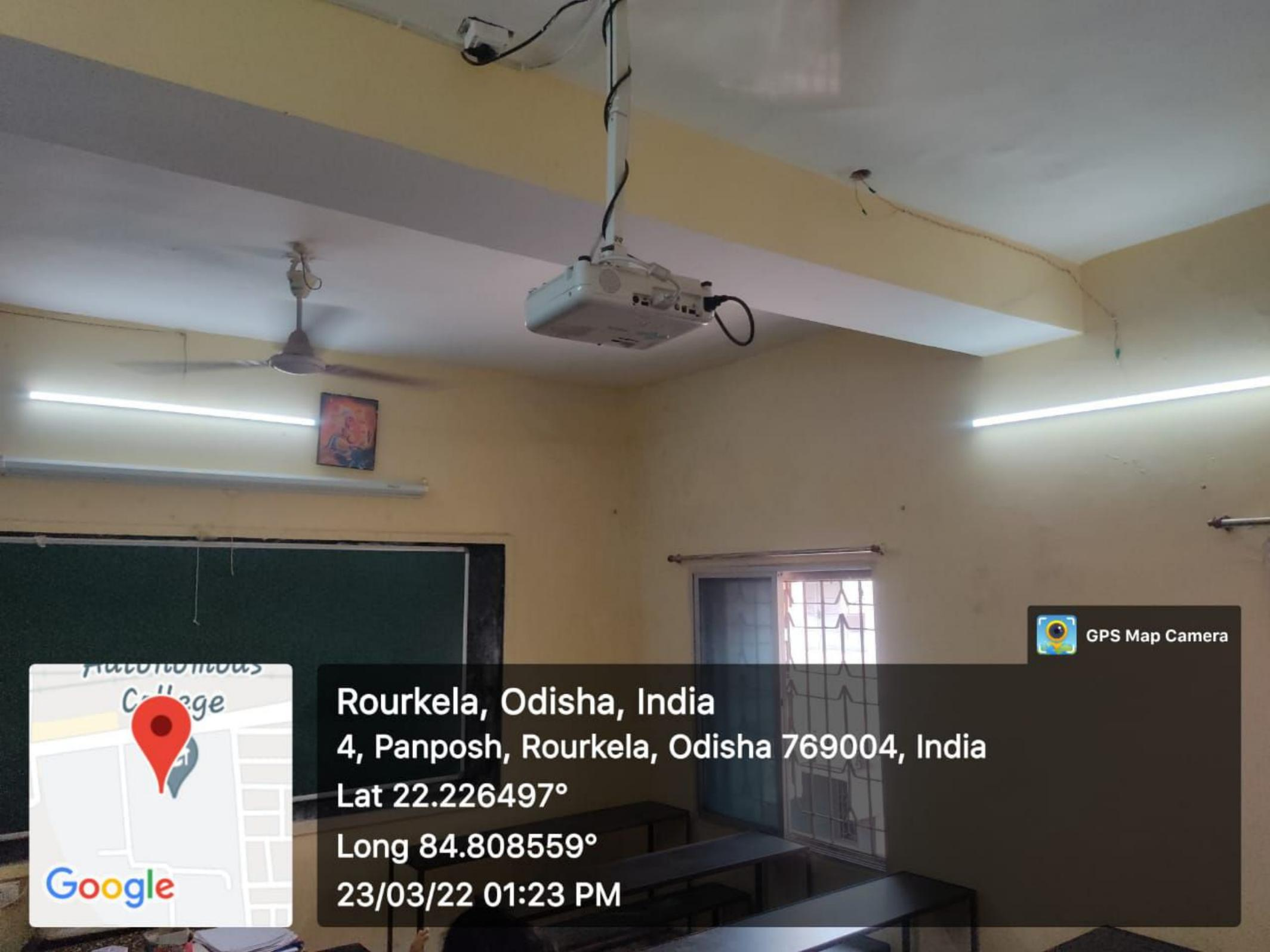
Rourkela, Odisha, India

4, Panposh, Rourkela, Odisha 769004, India

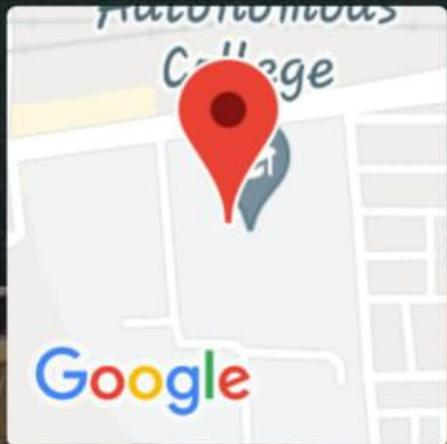
Lat 22.226326°

Long 84.808967°


22/03/22 11:11 AM



GPS Map Camera



Rourkela, Odisha, India
4, Panposh, Rourkela, Odisha 769004, India
Lat 22.226497°
Long 84.808559°
23/03/22 01:23 PM



GPS Map Camera



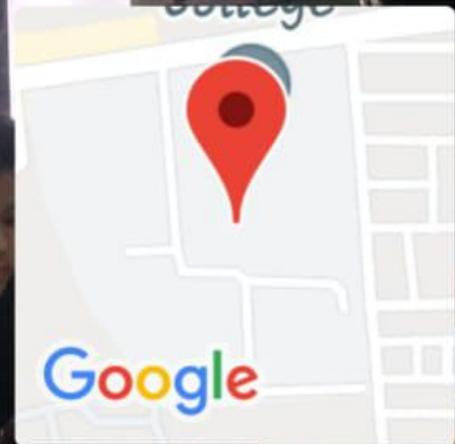
Rourkela, Odisha, India
4, Panposh, Rourkela, Odisha 769004, India
Lat 22.225762°
Long 84.808641°
23/03/22 01:12 PM



GPS Map Camera



Rourkela, Odisha, India
4, Panposh, Rourkela, Odisha 769004, India
Lat 22.225797°
Long 84.809028°
23/03/22 01:15 PM



Rourkela, Odisha, India

4, Panposh, Rourkela, Odisha 769004, India

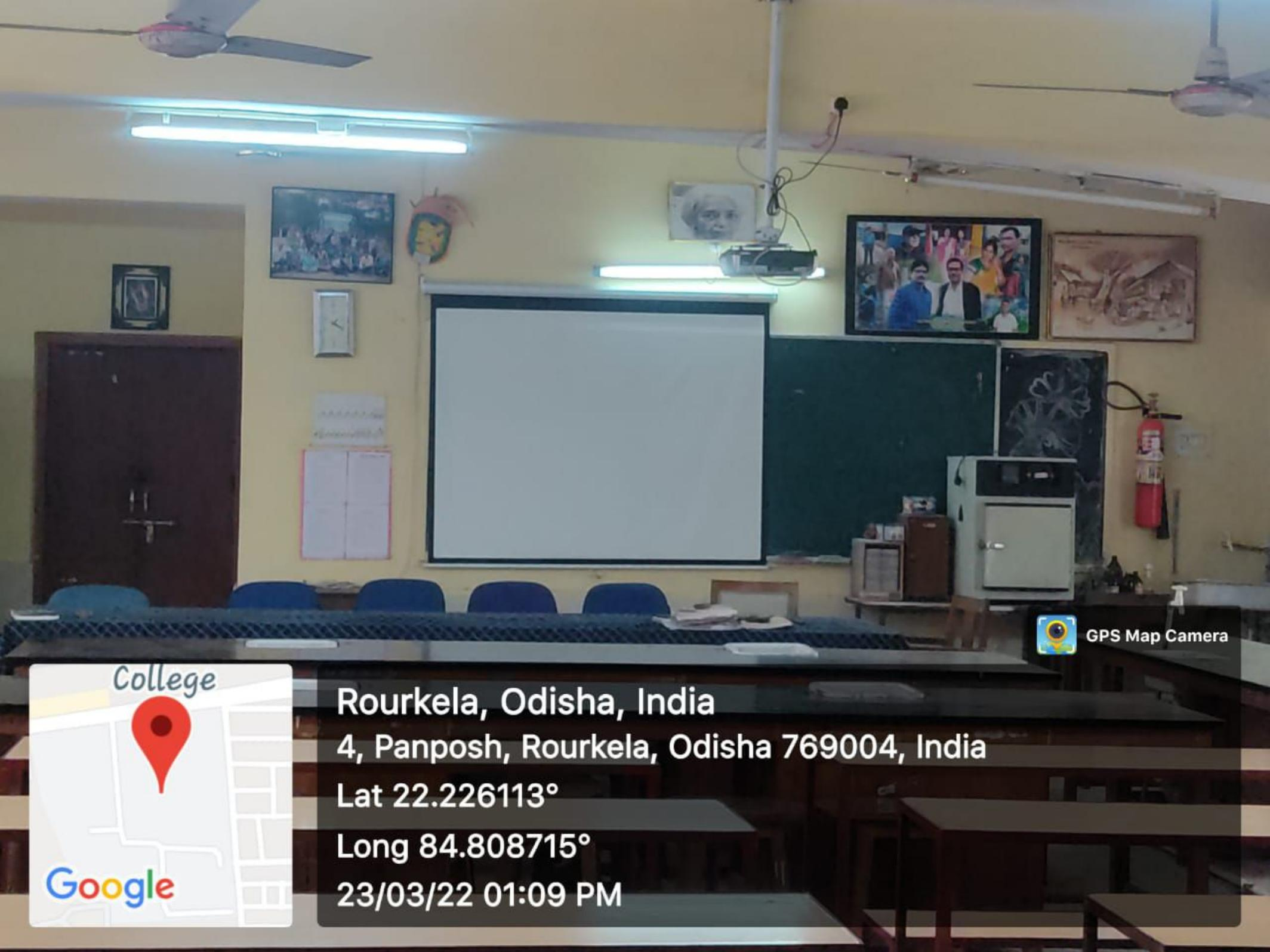
Lat 22.225792°

Long 84.808625°


23/03/22 01:12 PM



GPS Map Camera



GPS Map Camera



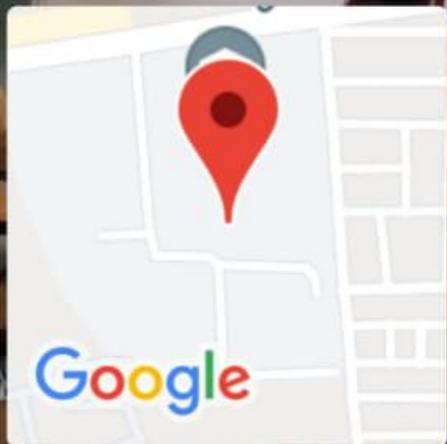
Rourkela, Odisha, India

4, Panposh, Rourkela, Odisha 769004, India

Lat 22.226113°

Long 84.808715°

23/03/22 01:09 PM



Rourkela, Odisha, India

4, Panposh, Rourkela, Odisha 769004, India


Lat 22.225621°

Long 84.808825°

23/03/22 01:05 PM



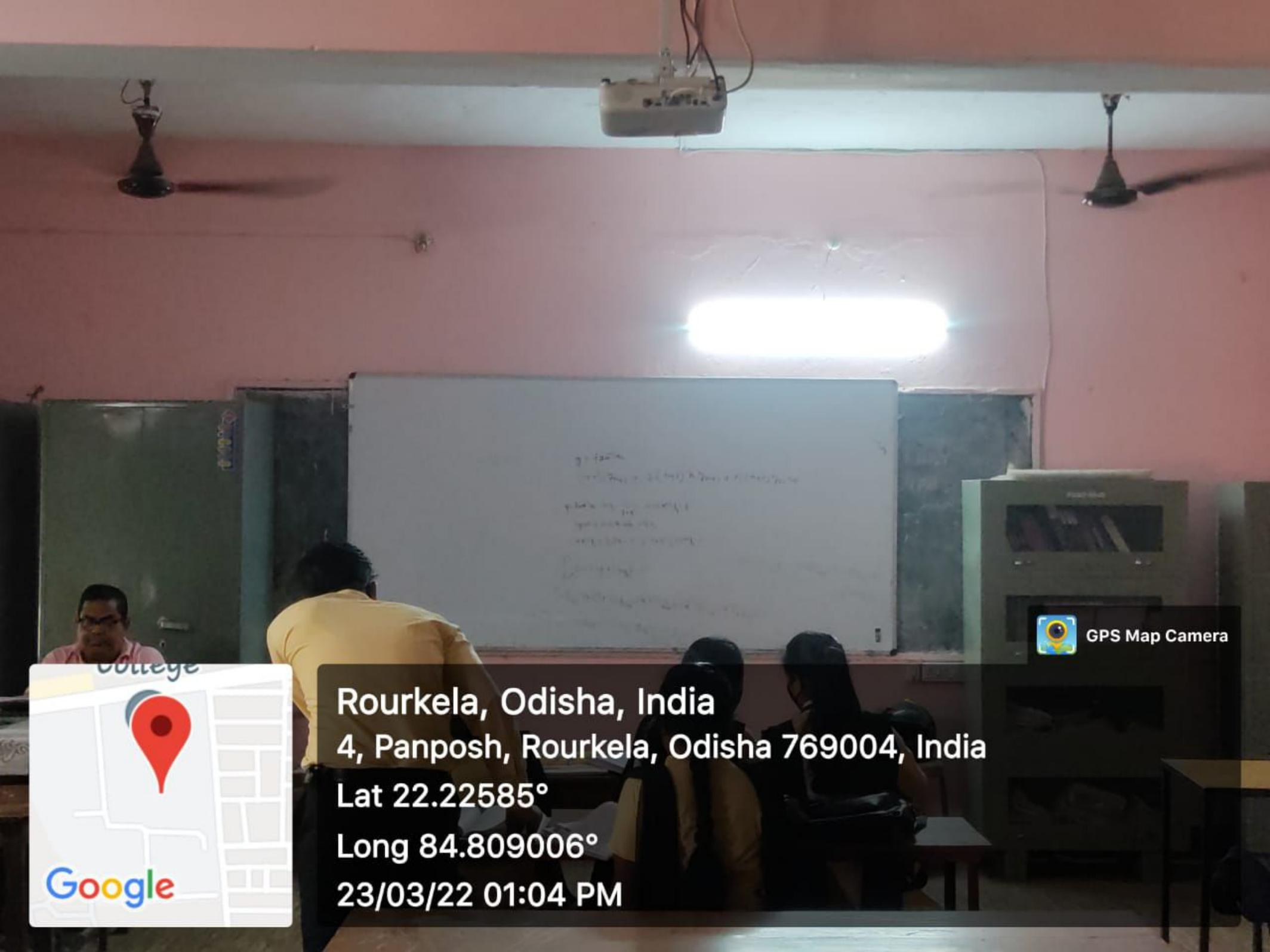
GPS Map Camera



Rourkela, Odisha, India
4, Panposh, Rourkela, Odisha 769004, India
Lat 22.22562°
Long 84.80888°
23/03/22 01:06 PM



GPS Map Camera



GPS Map Camera



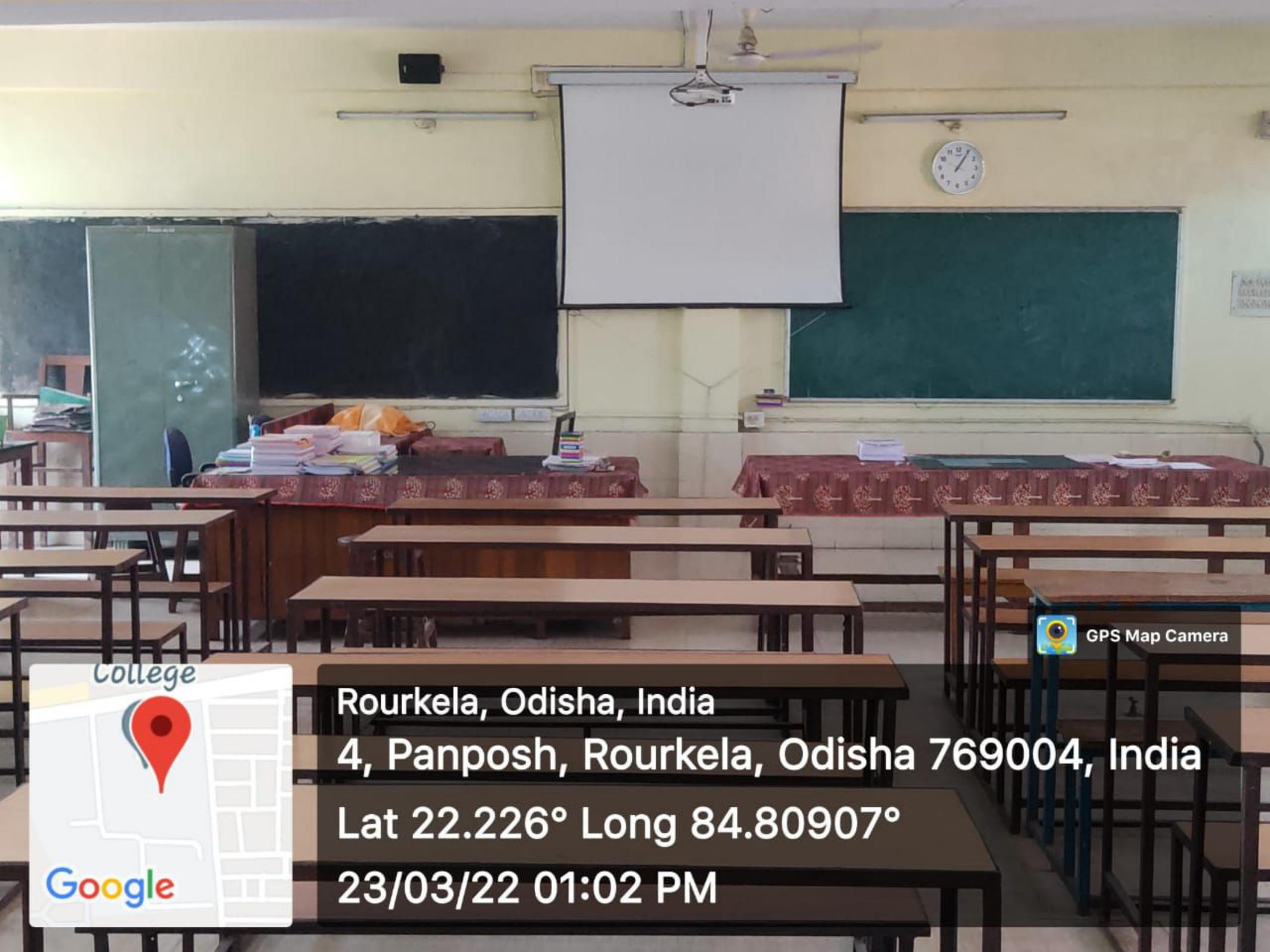
Rourkela, Odisha, India

4, Panposh, Rourkela, Odisha 769004, India

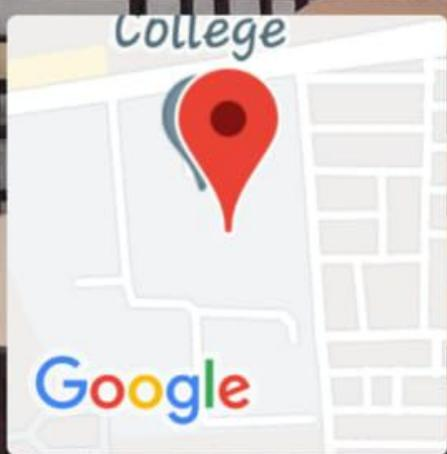
Lat 22.22585°

Long 84.809006°

23/03/22 01:04 PM



GPS Map Camera

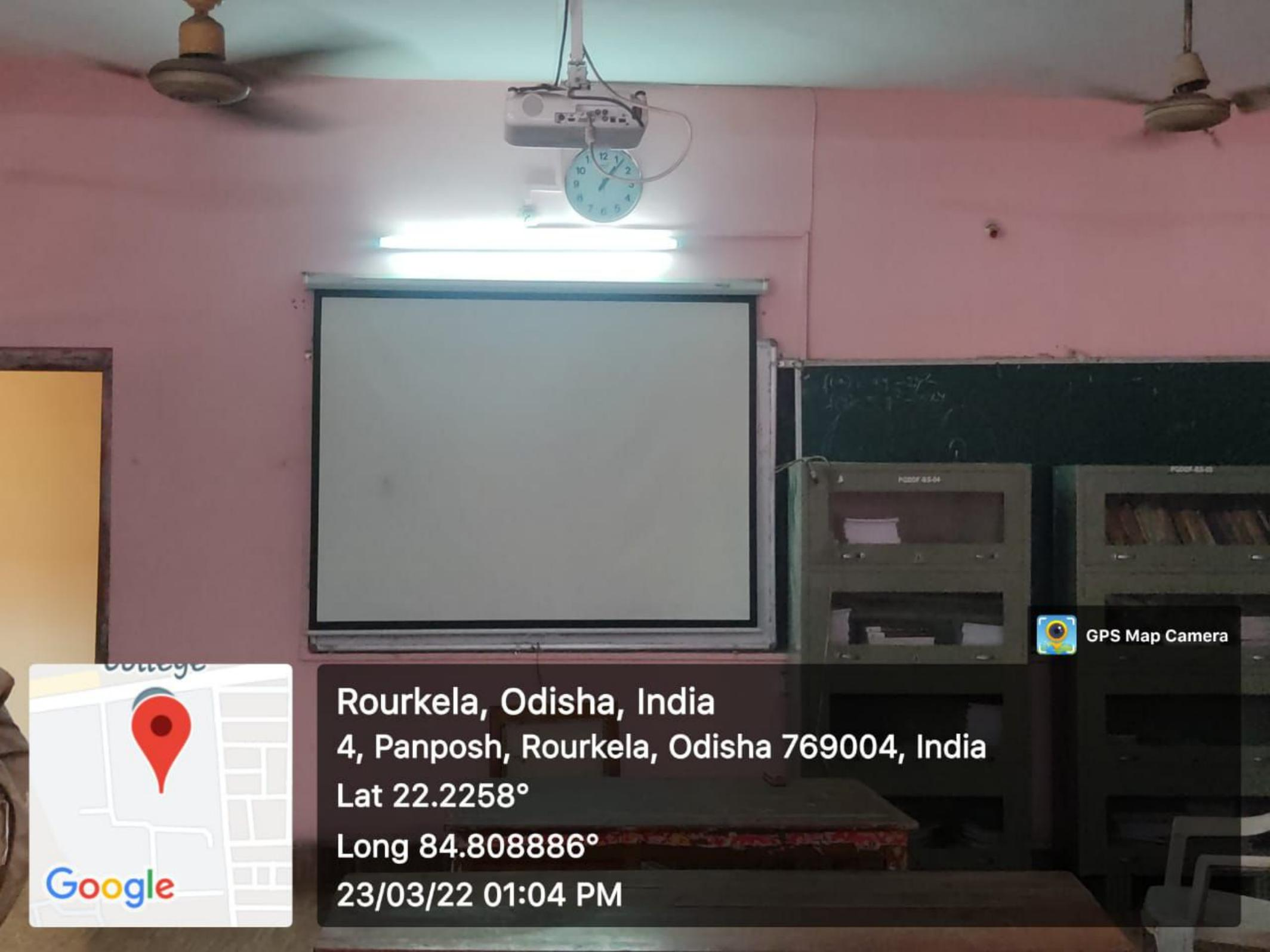


Rourkela, Odisha, India

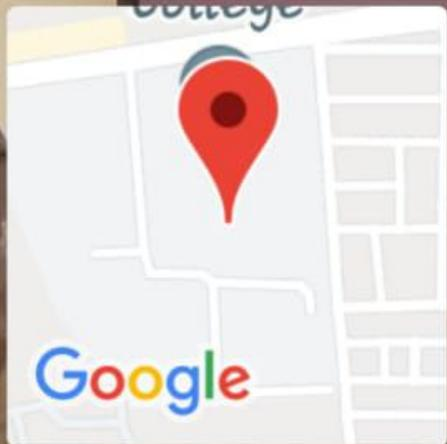
4, Panposh, Rourkela, Odisha 769004, India

Lat 22.226° Long 84.80907°

23/03/22 01:02 PM



GPS Map Camera



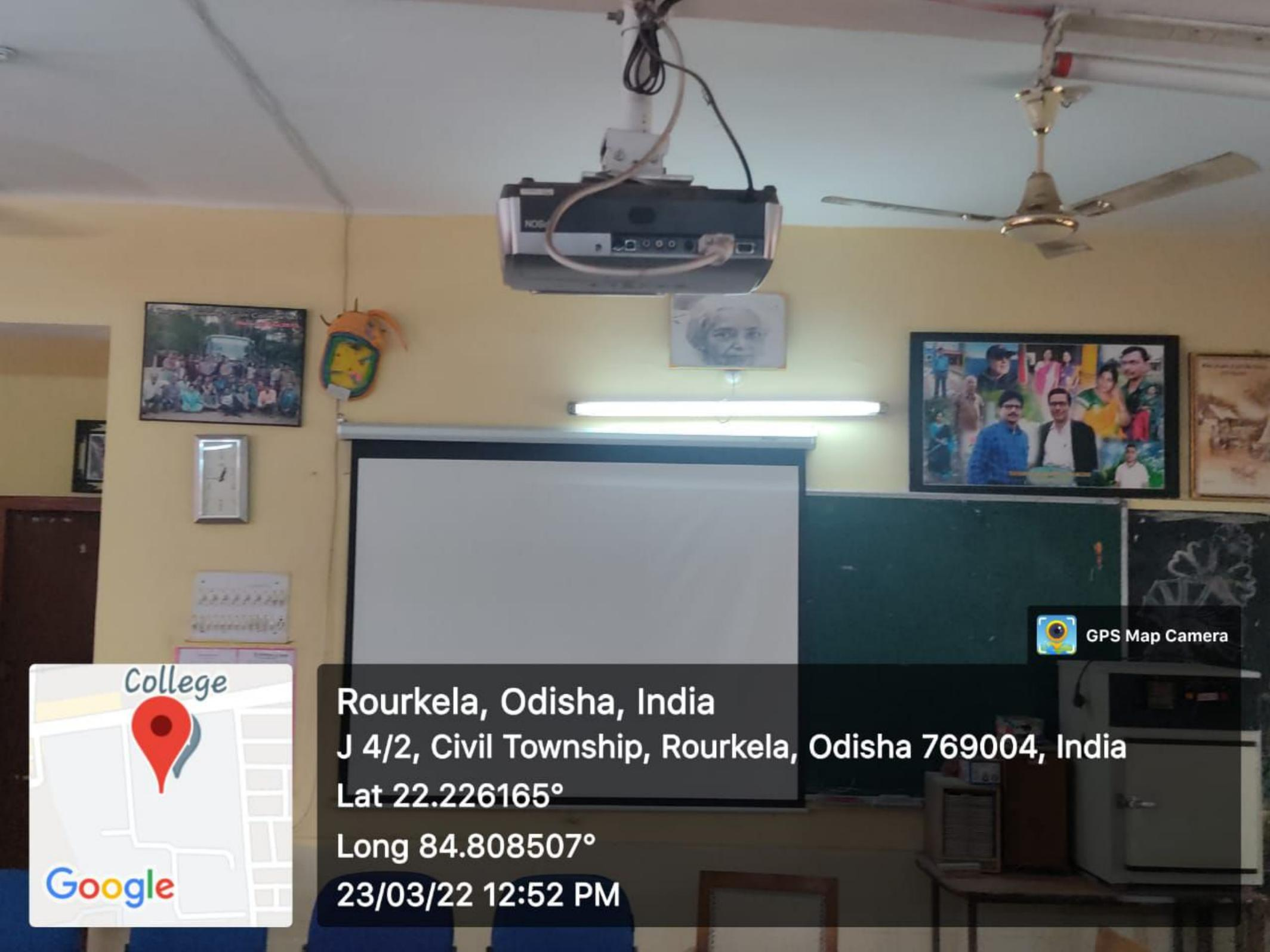
Rourkela, Odisha, India

4, Panposh, Rourkela, Odisha 769004, India

Lat 22.2258°

Long 84.808886°


23/03/22 01:04 PM



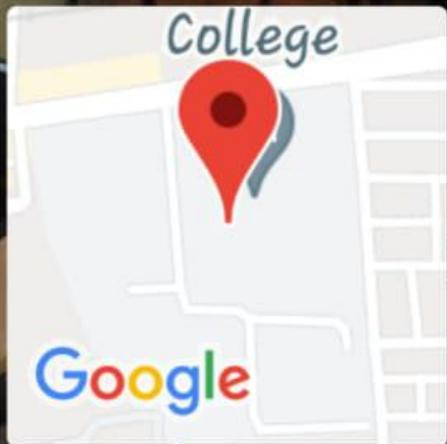
 GPS Map Camera



Rourkela, Odisha, India
J 4/2, Civil Township, Rourkela, Odisha 769004, India
Lat 22.226165°
Long 84.808507°
23/03/22 12:52 PM



GPS Map Camera



Rourkela, Odisha, India

J 4/2, Civil Township, Rourkela, Odisha 769004, India

Lat 22.226156°

Long 84.808507°

23/03/22 01:00 PM